

RAJENDRA MANE COLLEGE OF ENGINEERING AND TECHNOLOGY, AMBAV

Images of classroom and Seminar halls with ICT facilities

CLASSROOM NO: 1

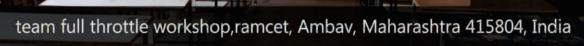


CLASSROOM NO: 2



CLASSROOM NO: 3





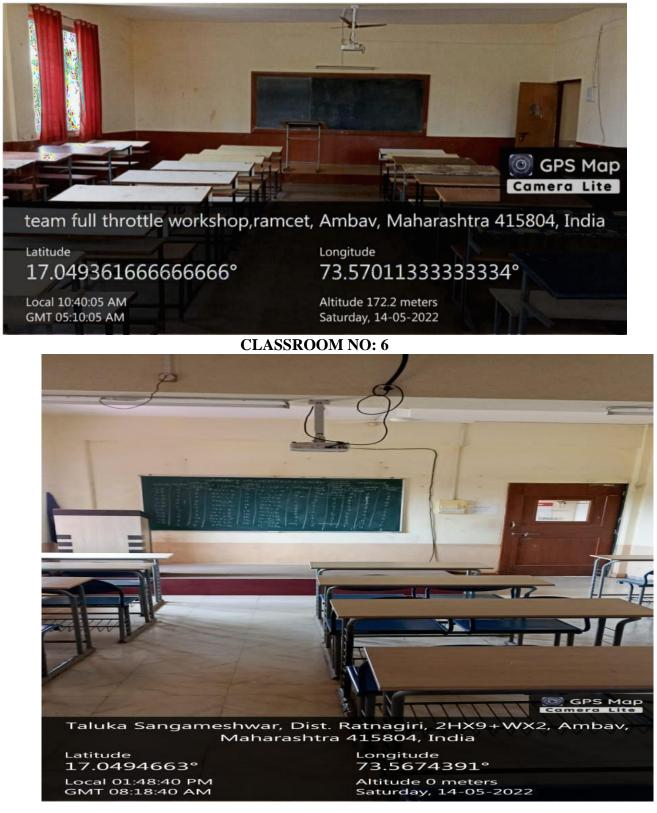
Latitude 17.0493616666666666°

Longitude 73.570113333333334°

O GPS Map

Local 10:40:05 AM GMT 05:10:05 AM Altitude 172.2 meters Saturday, 14-05-2022

CLASSROOM NO: 5



SEMINAR HALLS WITH ICT FACILITIES

SEMINAR HALL No:1



SEMINAR HALL No:2



SEMINAR HALL No: 3





PRINCIPAL Rejendra Mane College of Engineering & Technology Ambav, Devrukh. Tal. Sangameshwar Dist. Ratnagiri Pin : 415804 (Maharashfra)



IMAGES OF LABORATORIES

DEPARTMENTWISE LABORATORIES

Sr No	Name of Department	Page No
01	Mechanical Department Laboratories	7-14
02	Automobile Department laboratories	15-16
03	Electronics & Telecommunication Department Laboratories	17-21
04	Computer Department Laboratories	22-23



RAJENDRA MANE COLLEGE OF ENGINEERING AND TECHNOLOGY, AMBAV

MECHANICAL DEPARTMENT LABORATORIES Team MH-08 Racing pit shop 1 and 2



2HX9+VM2, Ambav, Maharashtra 415804, India

Latitude 17.04961171°

Local 10:56:21 AM GMT 05:26:21 AM Longitude 73.56911197°

Altitude 124.7 meters Wednesday, 11-05-2022



2HX9+PJ8, Ambav, Maharashtra 415804, India

Latitude 17.04946716°

Local 11:00:27 AM GMT 05:30:27 AM Longitude 73.56905384°

Altitude 118.94 meters Wednesday, 11-05-2022

THERMAL ENGINEERING LAB



2HX9+PJ8, Ambav, Maharashtra 415804, India

Latitude 17.04923062°

Local 11:07:25 AM GMT 05:37:25 AM Longitude 73.56899083°

Altitude 124.36 meters Wednesday, 11-05-2022

MEASUREMENT LAB



KINEMATICS OF MACHINERY LAB



2HX9+PJ8, Ambav, Maharashtra 415804, India

Latitude 17.04919245°

Local 11:08:21 AM GMT 05:38:21 AM Longitude 73.5689941°

Altitude 121.72 meters Wednesday, 11-05-2022

ENGINEERING MECHANICS LAB



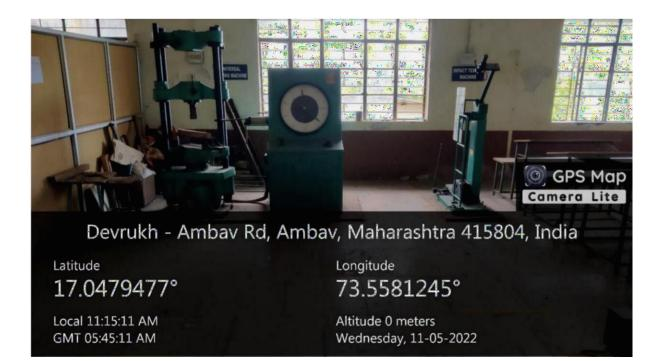
STRENGTH OF MATERIAL LAB



17.04911872°

Local 11:15:31 AM GMT 05:45:31 AM 73.56905461° Altitude 124.24 meters Wednesday, 11-05-2022

MATERIALS TECHNOLOGY LAB



HYDRAULIC MACHINERY LAB



Devrukh - Ambav Rd, Ambav, Maharashtra 415804, India

Latitude 17.04901502°

Local 11:17:23 AM GMT 05:47:23 AM Longitude 73.56922792°

Altitude 95.42 meters Wednesday, 11-05-2022



Latitude 17.04895725°

Local 11:18:45 AM GMT 05:48:45 AM ^{Longitude} 73.56919512°

Altitude 112.8 meters Wednesday, 11-05-2022

REFRIGERATION AND AIR CONDITIONING LAB



HEAT AND MASS TRANSFER LAB



Devrukh - Ambav Rd, Ambav, Maharashtra 415804, India

Latitude 17.04900366° Longitude 73.56929382°

Local 11:20:43 AM GMT 05:50:43 AM Altitude 103.41 meters Wednesday, 11-05-2022

DYNAMICS OF MACHINERY LAB



Taluka Sangameshwar, Dist. Ratnagiri, 2HX9+WX2, Ambav, Maharashtra 415804, India

Latitude 17.048865° Longitude 73.56935791°

Local 11:21:59 AM GMT 05:51:59 AM Altitude 108.93 meters Wednesday, 11-05-2022

MECHATRONICS LAB



IC ENGINE LAB



Devrukh - Ambav Rd, Ambav, Maharashtra 415804, India

Latitude 17.04889419°

Local 11:23:37 AM GMT 05:53:37 AM Longitude 73.56957431°

Altitude 108.5 meters Wednesday, 11-05-2022

CAD CAM LAB



Taluka Sangameshwar, Dist. Ratnagiri, 2HX9+WX2, Ambav, Maharashtra 415804, India

Latitude 17.04914093°

Local 03:25:18 PM GMT 09:55:18 AM Longitude 73.56972044°

Altitude 131.96 meters Wednesday, 11-05-2022



RAJENDRA MANE COLLEGE OF ENGINEERING AND TECHNOLOGY, AMBAV

AUTOMOBILE DEPARTMENT LABORATORIES

VECHCLE MAINTENANCE LABORATORY



CHASSIS AND BODY ENGINEERING LABORATORY



VEHICLE SYSTEMS LABORATORY



AUTOTRONICS LABORATORY





RAJENDRA MANE COLLEGE OF ENGINEERING AND TECHNOLOGY, AMBAV

ELECTRONICS & TELECOMMUNICATIONS DEPARTMENT LABORATORIES MICROWAVE ENGINEERING LAB



Devrukh - Ambav Rd, Ambav, Maharashtra 415804, India

Latitude 17.0460526°

Local 03:54:53 PM

GMT 10:24:53 AM

^{Longitude} 73.5481859°

Altitude 0 meters Wednesday, 11-05-2022

ELECTRONICS DEVICES & CIRCUITS LAB



COMMUNICATION ENGINEERING LAB



18

PROJECT LAB 1(SOFTWARE)



MICROPROCESSOR & NETWORKING ENGINEERING LAB



Taluka Sangameshwar, Dist. Ratnagiri, 2HX9+WX2, Ambav, Maharashtra 415804, India

Latitude 17.0497219°

Local 04:00:44 PM GMT 10:30:44 AM Longitude 73.5698356°

Altitude 0 meters Wednesday, 11-05-2022

INTEGRATED CIRCUIT LAB



INSTRUMENTAL & CONTROL LAB



2HX9+VM2, Ambav, Maharashtra 415804, India

Longitude

Latitude 17.049711666666667°

73.569493333333334°

Local 03:48:08 PM GMT 10:18:08 AM Altitude 203.4 meters Wednesday, 11-05-2022



PRINCIPAL Rajendra Mane College of Engineering & Technology Ambav, Devrukh. Tal. Sangameshwar Dist. Ratnagiri Pin : 415804 (Maharashtra)



RAJENDRA MANE COLLEGE OF ENGINEERING AND TECHNOLOGY, AMBAV

COMPUTER DEPARTMENT LABORATORIES

COMPUTER GRAPHICS LAB



DATABASE MANAGEMENT SYSTEM



DSA LAB-1



DSA LAB-2







PRINCIPAL Rejendra Mane College of Engineering & Technology Ambay, Devrukh. Tal. Sangameshwar Dist. Ratnagiri Pin : 415804 (Maharashtra)